

Alcoa Groundwater Pumping Test

COMMUNITY UPDATE AUGUST 2021

This monthly update provides a status of groundwater levels and water quality for key monitoring bores, including total extraction rates, as part of the Alcoa 12-month groundwater pumping test of the Upper Eastern View Formation (UEVF) aquifer.

In summary:

- This report covers the period of 24 July to 26 August 2021.
- The test is continuing to progress well, and all activities were conducted in accordance with the licence conditions.
- The daily pumping rate was at 4.32ML per day and from 6 August was reduced to 3.45ML per day as part of assessing the pumping test.
- 105.1ML was extracted and placed into the mine void waterbody during August, with a total of 409.6ML extracted since the pumping test commenced on 13 May 2021.
- The water level increased to RL -18.64m (an increase of 1.98m since 13 May 2021) which represents 13.7% of the proposed full volume of the waterbody. (Relative level, or RL, is the water level in metres below sea level.)
- There is no significant change to groundwater levels in the upper part of the UEVF aquifer which is gradually increasing, or the unconfined shallow Demons Bluff Group (DBG) and Perched Water Table (PWT) aquifers which are responding to natural climate variations.
- As expected, groundwater levels have declined within modelled expectations at the pumping bore in the lower part of the UEVF aquifer.
- Investigation triggers were reached for two out of the 12 nominated trigger bores. Triggers are set at conservative levels, and these occurrences do not represent any risk to groundwater dependent ecosystems or any other users.
 - One occurrence (SOBN 116459 refer Figure 1 below) was due to an exceedance by 1cm for a period of 24 hours.
 - One occurrence (PWT MW64 refer Figure 1 below) attributed to natural climate variability and is not related to the pumping test.
- Further information about the 12-month groundwater pumping test can be found in this <u>fact</u> <u>sheet</u>.

Water Monitoring Plan

The 12-month groundwater pumping test commenced on 13 May 2021 and is underpinned by a comprehensive water monitoring plan approved by Southern Rural Water. The plan will ensure the groundwater extraction is not threatening groundwater dependent ecosystems that may connect to the aquifer underlying and surrounding the mine, or adversely impact any other users.

Water extraction rates, groundwater levels and quality, and the waterbody level are closely monitored by a specialist consultant. Results are reported monthly to the co-regulator technical working group (inclusive of Alcoa, Southern Rural Water, Department Environment Land Water and



Planning, EPA Victoria, Earth Resources Regulation, Barwon Water and CCMA) for review, and an update is published for the community.

A total of 1,500ML is permitted to be extracted during the pumping test, with a maximum daily extraction limit of 5.18ML.

To monitor groundwater levels and quality during the pumping test, 28 bores have been selected with 12 of those also nominated as trigger bores. The location of the trigger and other monitoring bores are shown in Figure 1 below.

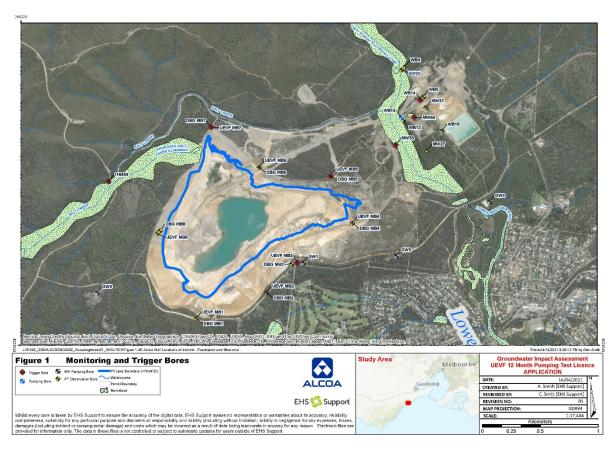


Figure 1: Trigger and other monitoring bore locations.

Each of the trigger bores has defined water level and/or water quality thresholds, known as triggers, and defined response actions in the event that a trigger is met. The triggers and responses, known as trigger rules, were developed in consultation with a specialist consultant and Southern Rural Water.

Each trigger has been set at a conservatively low level to ensure we are alerted early, and, if necessary, able to act quickly during the pumping test to prevent damage to groundwater dependent ecosystems. In total there are five separate trigger rules, with these applying in various combinations to the 12 trigger bores. Each trigger rule has different responses ranging from additional monitoring to reducing the pumping rate.

Data from key Barwon Water monitoring bores in the vicinity is also included in the water monitoring plan for analysis. This data is provided by Barwon Water.



Extraction rates

| Month | Volume extracted (ML) | Maximum daily volume extracted (ML) | Total volume extracted to date (ML) |
|----------------------|-----------------------|-------------------------------------|-------------------------------------|
| May 2021 (from 13/5) | 53.6 ML | 3.45ML | 53.6 ML |
| June 2021 | 118.3ML | 4.32ML | 171.9ML |
| July 2021 | 132.6ML | 4.32ML | 304.5ML |
| Aug 2021 | 105.1ML | 4.32ML | 409.6ML |

Note: SRW License allows a maximum daily limit of 5.18ML, and total extracted volume limit of 1500ML.

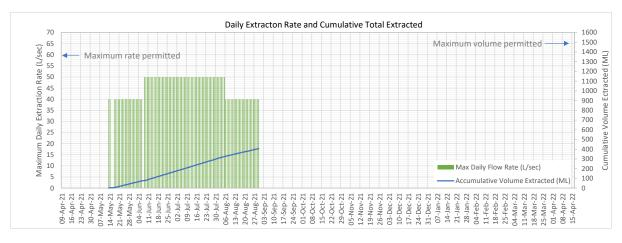


Figure 2: Daily extraction rate and cumulative total extracted

Waterbody level

| Date | Waterbody level RL (m) | Monthly Rainfall (mm) | Waterbody % Full |
|---------------|------------------------|-----------------------|------------------|
| 26 April 2021 | -20.93m | N/A | 10.3% |
| 24 May 2021 | -20.42m | 163.2mm | 11.1% |
| 21 June 2021 | -19.93m | 65.8mm | 11.8% |
| 19 July 2021 | -19.41m | 84.6mm | 12.5% |
| 30 Aug 2021 | -18.64m | 29.6mm | 13.7% |

Note: Total estimated volume of the water body is 17,200ML (17.2GL) at RL 5.5m (subject to future bathymetry surveys).

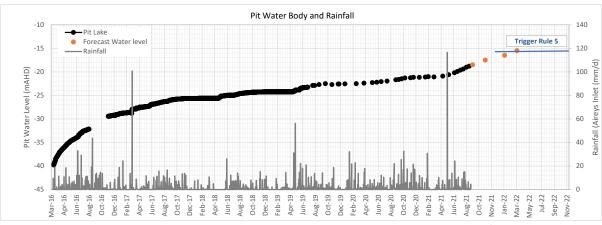


Figure 3: Pit waterbody level and rainfall (forecast water level based on average rainfall and 4.32ML/day inflow)



Groundwater level monitoring and trigger status

Table 1: Groundwater level monitoring and trigger status.

| Bore | Overall status | Action / Comment |
|------------------|--------------------|--|
| UEVF WB14 | No trigger reached | Continue to monitor |
| UEVF SOBN 116459 | Rule 3 Trigger | Rule 3 trigger was exceeded by 1cm for a period of 24hours. As the pump was reduced 40L/sec just prior to this trigger observation (and the water levels are again increasing) the action is to continue to monitor. |
| UEVF MB3 | No trigger reached | Continue to monitor |
| UEVF MB5 | No trigger reached | Continue to monitor |
| UEVF MB7 | No trigger reached | Continue to monitor |
| UEVF MB8 | No trigger reached | Continue to monitor |
| DBG MB3 | No trigger reached | Continue to monitor |
| DBG MB5 | No trigger reached | Continue to monitor |
| DBG MB7 | No trigger reached | Continue to monitor |
| DBG MB8 | No trigger reached | Continue to monitor |
| PWT MW33 | No trigger reached | Continue to monitor |
| PWT MW64 | Rule 2 Trigger | Rule 2 trigger reached. A result of climate variability. Continue to monitor. |

Barwon Water Anglesea borefield monitoring data

The Anglesea borefield is one of a number of water sources that can supplement the existing Greater Geelong water supply system for Barwon Water. Access to groundwater from the Lower Eastern View Formation (LEVF) is governed by a bulk entitlement, issued by the Victorian Government.

During operation, Barwon Water reports monthly on the status against the threshold level for two key bores. They have recommenced these monthly updates for the duration of the Alcoa pumping test. The Anglesea borefield groundwater level trigger components (P8 or P19) were not reached during this reporting period.

For more information on the Anglesea borefield and the monthly updates please see the <u>Barwon Water website</u>.